

India Meteorological Department (Ministry of Earth Sciences)

HOURLY UPDATE ON VERY SEVERE CYCLONIC STORM 'YAAS'

BULLETIN NO. 14

DATE: 26-05-2021 TIME OF ISSUE: 1030 HRS IST


DATE/TIME (IST) OF BASED ON 26-05-2021 (0930 HRS IST)					
OBSERVATION	BASED ON 20-03-2021 (0930 HRS 131)				
LOCATION	THE VERY SEVERE CYCLONIC STORM 'YAAS' (PRONOUNCED				
LATITUDE/LONGITUDE	AS 'YASS') LAY CENTRED AT 0930 HRS IST OF THE 26 TH MAY,				
	2021 OVER NORTHWEST BAY OF BENGAL NEAR LATITUDE				
	21.25°N AND LONGITUDE 87.0°E, ABOUT 30 KM SOUTH-				
	SOUTHEAST OF BALASORE.				
CURRENT INTENSITY NEAR CENTRE	130-140 KMPH GUSTING TO 155 KMPH				
PAST MOVEMENT	MOVED NORTH-NORTHWESTWARDS WITH A SPEED OF ABOUT 16 KMPH DURING PAST 06 HOURS.				
FORECAST MOVEMENT	LANDFALL PROCESS CONTINUES. IT WILL TAKE ABOUT 3				
AND INTENSITY	HOURS TO COMPLETE. THE SYSTEM WOULD CROSS NORTH				
	ODISHA-WEST BENGAL COASTS TO THE SOUTH OF BALASORE				
	WITHIN NEXT 03 HOURS AS A VERY SEVERE CYCLONIC				
	STORM WITH WIND SPEED OF 130-140 KMPH GUSTING TO 155				
	KMPH.				
FORECAST RAINFALL	ODISHA: LIGHT TO MODERATE RAINFALL AT MOST PLACES WITH HEAVY TO VERY HEAVY RAINS AT A FEW PLACES WITH EXTREMELY HEAVY FALLS AT ISOLATED PLACES IN JAGATSINGHPUR, KENDRAPARA, JAJPUR, BHADRAK, BALASORE, MAYURBHANJ, CUTTACK, DHENKANAL, KEONJHARGARH AND HEAVY FALLS AT ISOLATED PLACES IN PURI, KHURDA, ANGUL, DEOGARH, SUNDERGARH ON 26 TH MAY.				
	WEST BENGAL: LIGHT TO MODERATE RAINFALL AT MOST PLACES WITH EXTREMELY HEAVY RAINFALL AT ISOLATED PLACES OVER MEDINIPUR AND HEAVY TO VERY HEAVY RAINFALL AT ISOLATED PLACES OVER JHARGRAM, BANKURA, SOUTH 24 PARGANAS AND HEAVY FALLS AT ISOLATED PLACES OVER PURULIA, NADIA, MURSHIDABAD, EAST BARDHAMAN, HOWRAH, HOOGHLY, KOLKATA, NORTH 24 PARGANAS, HALDIA, DARJEELING, KALIMPONG DISTRICTS ON 26 TH MAY JHARKHAND: LIGHT TO MODERATE RAINFALL AT MOST PLACES WITH HEAVY TO VERY HEAVY RAINFALL AND EXTREMELY HEAVY FALLS AT ISOLATED PLACES ON 26 TH & 27 TH MAY.				

FORECAST WIND SPEED (KMPH) DURING LANDFALL FORECAST STORM	130-140 KMPH GUSTING TO 155 KMPH ALONG AND OFF BHADRAK AND BALASORE DISTRICTS AND 100-110 KMPH GUSTING TO 120 KMPH ALONG AND OFF KENDRAPARA DISTRICT AT THE TIME OF LANDFALL. WINDSPEED WILL DECREASE GRADUALLY AFTER LANDFALL BECOMING 65-75 KMPH GUSTING TO 85 KMPH BY EVENING. TIDAL WAVES OF HEIGHT 2-3 METERS ABOVE ASTRONOMICAL
SURGE	TIDE ARE LIKELY TO INUNDATE LOW LYING AREAS OF BALASORE, BHADRAK AND ABOUT 2 METERS ABOVE ASTRONOMICAL TIDE ARE LIKELY TO INUNDATE LOW LYING AREAS OF MEDINIPUR, SOUTH 24 PARGANAS, KENDRAPARA & JAGATSINGHPUR DISTRICTS AROUND THE TIME OF LANDFALL.
REALISED WEATHER	WIND REPORTED AT 0930 HOURS IST OF 26.05.2021 IN KMPH: 80-90 KMPH GUSTING TO 100 KMPH IS PREVAILING ALONG AND OFF NORTH ODISHA COAST. 70-80 KMPH GUSTING TO 90 KMPH IS PREVAILING ALONG AND OFF ADJOINING WEST BENGAL COAST. WINDS REPORTED IN KMPH: ODISHA: BALASORE-87, CHANDBALI-74., PARADIP- 33, BHUBANESHWAR-33 AND WEST BENGAL: - DIGHA- 44. RAINFALL IN CM (REPORTED DURING 0830 HOURS IST OF 25.05.2021 TO 0930 HOURS IST OF 26.05.2021): ODISHA:- BALASORE-6.7, CHANDABALI- 38.8, PARADIP-20.2,
	RAINFALL IN CM (REPORTED DURING 0830 HOURS IST OF 25.05.2021 TO 0830 HOURS IST OF 26.05.2021): WEST BENGAL: DIGHA-5.5, DIAMOND HARBOUR-3.3 AND HALDIA-3.2.

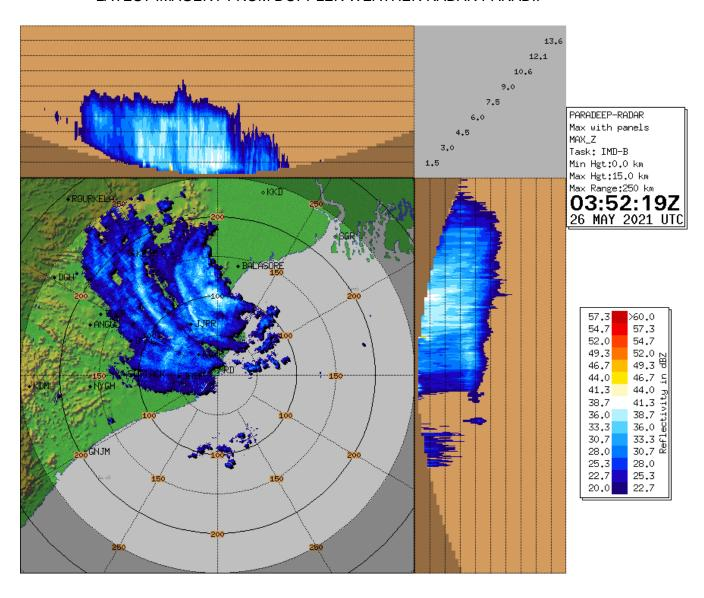
SAT : INSAT-3D IMG IMG_TIR1_TEMP 10.8 um 26-05-2021/(0400 to 0427) GMT 26-05-2021/(0930 to 0957) IST



L1C Mercator

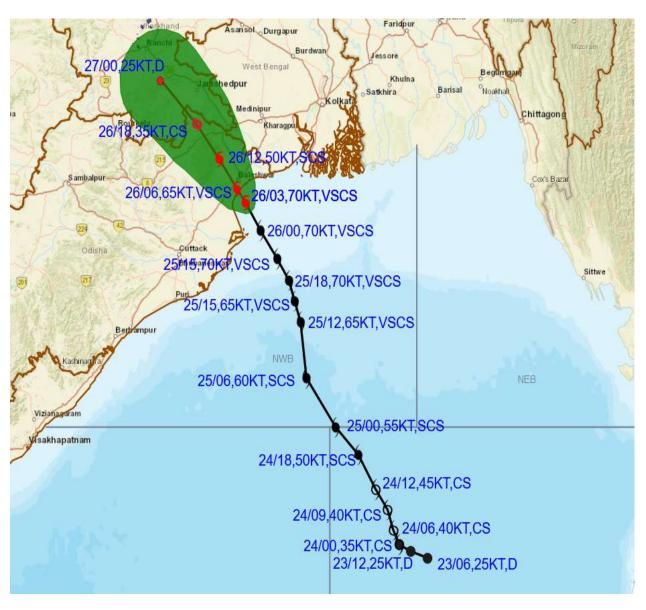


LATEST IMAGERY FROM DOPPLER WEATHER RADAR PARADIP





OBSERVED AND FORECAST TRACK ALONGWITH CONE OF UNCERTAINITY OF VERY SEVERE CYCLONIC STORM "YAAS" OVER NORTHWEST BAY OF BENGAL BASED ON 0300 UTC OF 26th MAY, 2021



DATE/TIME IN UTC IST=UTC + 0530

L: LOW PRESSURE AREA

WML: WELL MARKED LOW PRESSURE AREA

D: DEPRESSION (17-27 KT)

DD: DEEP DEPRESSION (28-33 KT) CS: CYCLONIC STORM (34-47 KT)

SCS: SEVERE CYCLONIC STORM (48-63KT)

VSCS: VERY SEVERE CYCLONIC STORM (64-89 KT)

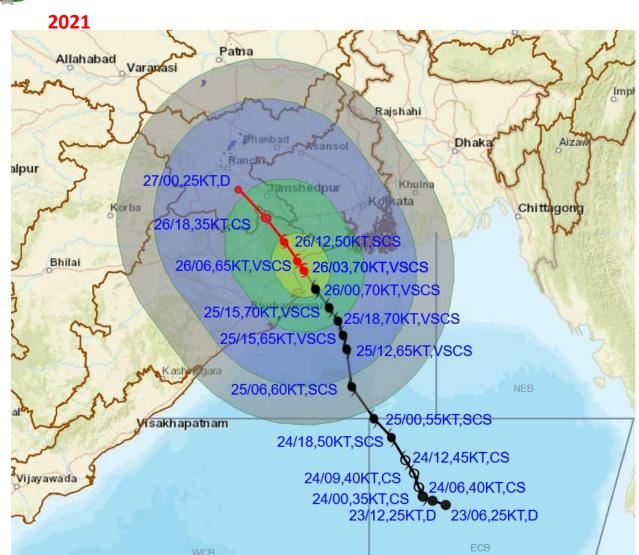
ESCS: EXTREMELY SEVERE CYCLONIC STORM (90-119 KT)

SuCS: SUPER CYCLONIC STORM (≥ 120 KT)





OBSERVED AND FORECAST TRACK ALONGWITH QUADRANT WIND DISTRIBUTION OF VERY SEVERE CYCLONIC STORM "YAAS" OVER NORTHWEST BAY OF BENGAL BASED ON 0300 UTC OF 26th MAY,



DATE/TIME IN UTC
IST=UTC + 0530
L: LOW PRESSURE AREA
WML: WELL MARKED LOW PRESSURE AREA
D: DEPRESSION (17-27 KT)
DD: DEEP DEPRESSION (28-33 KT)
CS: CYCLONIC STORM (34-47 KT)

SCS: SEVERE CYCLONIC STORM (48-63KT)
VSCS: VERY SEVERE CYCLONIC STORM (64-89 KT)

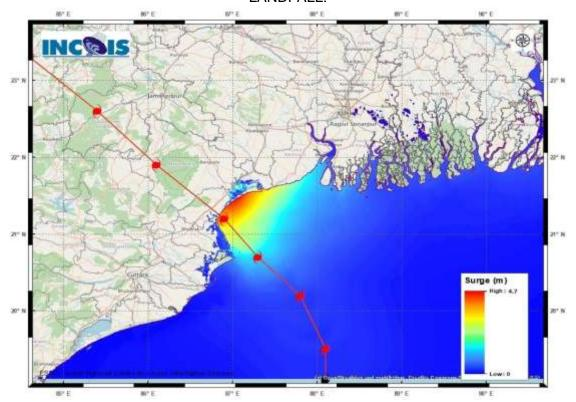
ESCS: EXTREMELY SEVERE CYCLONIC STORM (94-89 KT)

SuCS: SUPER CYCLONIC STORM @ 120 KT)

Γ	•	LESS THAN 34 KT	
ı	6	34-47 KT	
ı	6	≥ 48 KT	
ı		OBSERVED TRACK	
ı		FORECAST TRACK	
ı		CONE OF UNCERTAINTY	
1	AREA	OF MAXIMUM SUSTAINED WIND SPEED:	
Г	8 9	28-33 KT (52-61 KMPH)	
L		34-49 KT (62-91 KMPH)	
ı	g		
		≥ 64 KT (≥118 KMPH)	

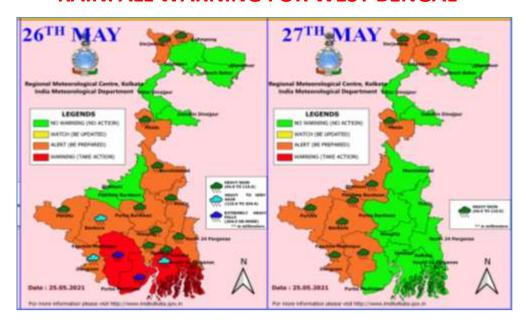
	IMPACT O	VER THE SEA
MSW (knot/kmph)	Impact	Action
28-33 (52-61)	Very rough seas	Total suspension of fishing operations
34-49 (62-91)	High to very high seas	Total suspension of fishing operations
50-63 (92-117)	Very high seas	Total suspension of fishing operations
≥ 64 (≥118)	Phenomenal	Total suspension of fishing operations

STORM SURGE FORECAST AROUND THE TIME OF LANDFALL:

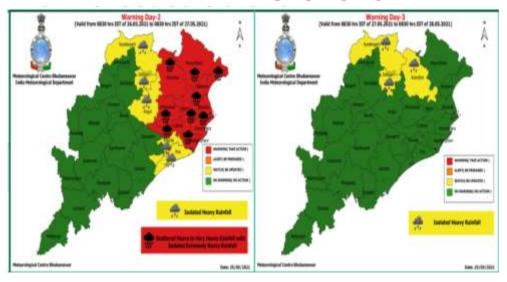


MANDAL/TALUK	DISTRICT	STATE / UNION TERRITO RY	NEAREST PLACEOF HABITATIO N	STORM SURGE (M)	EXPECTED INUNDATION EXTENT (KM)
BALESHWAR	BALESHWAR	ODISHA	KUMBHIRGARI	2.2-4.7	UPTO 3.53
BHADRAK	BHADRAK	ODISHA	MOHANPUR	1.5-3.9	UPTO 9.00
JAGATSINGHPUR	JAGATSINGHAPUR	ODISHA	MUSADIA	0.3-0.5	UPTO 0.28
KENDRAPARHA	KENDRAPARA	ODISHA	TIKAYAT NAGAR	0.2-1.7	UPTO 5.47
KANTHI	PURBA MEDINIPUR	WEST BENGAL	SAFAR CHATA	0.5-2.9	UPTO 1.50
DIAMOND HARBOUR	SOUTH 24 PARGANAS	WEST BENGAL	CHAKLOKNATH	0.2-1.2	UPTO 0.78
BASIRHAT	NORTH 24 PARGANAS	WEST BENGAL	AMLAMETHI	0.3-1.0	UPTO 0.37
TAMLUK	PURBA MEDINIPUR	WEST BENGAL	JAMITTA	0.3-1.3	UPTO 0.42
ULUBERIYA	HAORA	WEST BENGAL	DENANCHAR ORPHULICHAR	0.3-0.5	UPTO 0.42

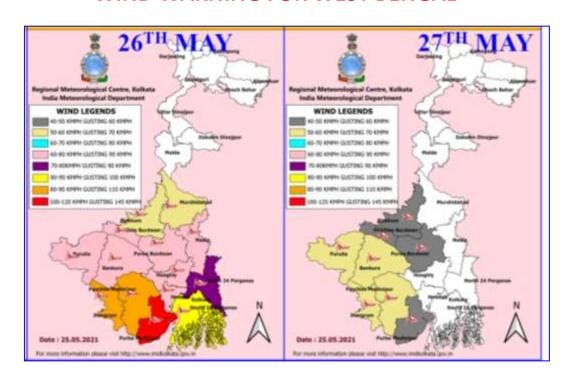
RAINFALL WARNING FOR WEST BENGAL



RAINFALL WARNING FOR ODISHA



WIND WARNING FOR WEST BENGAL



WIND WARNING FOR ODISHA

